

MICHELLE LUJAN GRISHAM GOVERNOR JAMES C. KENNEY CABINET SECRETARY

PUBLIC INVOLVEMENT PLAN (PIP)

Air Quality Bureau Air Permit Application

Version 07.15.22

Date: September 7, 2022, revised 9/8/2022 Applicant: ConocoPhillips Company Facility Name: Zia Hills Central Facility Air Quality Permit Application Number: 7746M9 Location: Approximately 24.9 miles southeast of Malaga, Lea County, New Mexico. Latitude: 32.021944 Longitude: -103.712500

1. Overview of Air Quality Bureau's plan of action for addressing the community's needs and concerns for processing Air Quality Permit Applications:

The New Mexico Environment Department (Department), Air Quality Bureau (AQB) developed this Public Involvement Plan (PIP) for the processing of air quality permit applications in accordance with the requirements at 20.2.72 NMAC for this facility. This air quality regulation does require public participation outreach throughout different stages of the permitting process. The AQB will meet the public participation requirements by following this PIP, which includes all applicable policy, regulatory and statutory public participation requirements.

In developing this PIP, community participation needs for this permitting action were assessed to ensure appropriate promotion of public outreach by identifying whether there is a combination of environmental and demographic factors (i.e., low income community, minority community, limited English proficiency individuals, Linguistically Isolated Households, etc.) that may impact public participation. This assessment identifies community outreach needs and provides for public access opportunities above and beyond statutorily mandated requirements, and underscores the provision of adequate public access to information about this permit application.

As much as possible, public participation and informational activities related to this permit application will be held within the regulatory timelines outlined below.

a. AQB regulations at 20.2.72 NMAC require that the application must be ruled complete or incomplete no more than 30 days after receipt, and that a public notice for this application must be published in a newspaper of general circulation where the facility is located. See section 4.c below for more information.

The public notice contains a paragraph in Spanish directing Spanish speaking interested parties to call the AQB at (505) 372-8373 to speak to Spanish speaking staff for additional information regarding this permitting action.

b. Normally the AQB would provide a copy of the public notice, the air quality permit application, and this PIP to the Hobbs NMED field office, but due to current Covid-19 access restrictions for protection of both public employees and the protection of the general public these materials are instead available on the NMED website (see section 2.a).

- c. AQB regulations require that the public notice be sent to interested parties maintained on a mailing list. See Section 4.b below for more information.
- d. AQB regulations require that the public notice be sent to the "appropriate agency" as defined at 20.2.72 NMAC. See Section 4.e below for more information.
- e. In accordance with the evaluation of the site location and associated demographics, no additional means for disseminating information are planned at this time.
- f. Public notice shall be followed by a 30-day public comment period that starts on the day that the notice is published in the newspaper. See Section 4.g below for details.
- g. AQB regulations require that the permit must be issued, issued subject to conditions, or denied within ninety (90) days after the department deems the application administratively complete.

2. Contact list of AQB staff with phone numbers and email addresses:

a. AQB contact for questions about this application or PIP (included in public notices and outreach materials):

Julia Kuhn New Mexico Environment Department Air Quality Bureau 525 Camino de los Marquez, Suite 1 Santa Fe, New Mexico, 87505 505-629-2893 Julia.Kuhn@state.nm.us

Electronic copies will be available at the following link, which will be included in public notices and outreach materials as appropriate: <u>https://www.env.nm.gov/public-notices/</u>.

b. Non-English Language Speaker Assistance and Accommodations

The AQB may hold public meetings, open houses, stakeholder meetings, and/or a formal hearing depending on the interest in the application. Language assistance services may be arranged for translation of documents for meetings, for translators during meetings and for obtaining services for persons with disabilities. A phone-based interpretation service may be available for languages other than English.

3. Description of the community/stakeholder groups:

To provide for adequate public participation opportunities and meaningful involvement of persons regarding this permit application and to address potential or existing environmental justice areas, the affected communities must first be identified, informed about proposed environmental actions affecting the community, and invited to share their comments and concerns. The EJSCREEN tool developed by the U.S. Environmental Protection Agency (EPA) helps identify communities that are low income and minority populations that may benefit from a variety of approaches for notification and outreach communication.

Using the default 4-mile radius from the facility, the results of the EJScreen ACS Summary Report (attached) are listed in the table below. [https://ejscreen.epa.gov/mapper/]

Population and Income Data	

Total Population:	3	Per capita income of community (2015-2019): \$32,920	
People of Color Population, %:	23	US Per Capita Income*: \$35,384	
Total number of households:	2	Total Number (and Percent) of Linguistically Isolated Households:0 (0%)	

*US Per Capita Income 2016-2022; https://www.census.gov/quickfacts/fact/table/US/INC910219

Population by Race, %		Population by Ability to Speak English, %
White 97		Speak Only English 83
Black	0	Non-English at Home 17
American Indian	2	Speak English "very well" 5
Asian	0	Speak English "well" 8
Pacific Islander	0	Speak English "not well" 4
Some Other Race	1	Speak English "not at all" 0
Two or More Races	0	Speak English "less than very well" 12

Linguistically Isolated Household Details, %		List other Languages (if applicable)
Speak Spanish	N/A	///////////////////////////////////////
Speak Other Indo-European Languages	0	
Speak Asian Pacific Island Languages	0	
Speak Other Languages	0	

N/A = Not Applicable because there are no linguistically isolated households

In addition, the following community or stakeholder groups have been identified: Wildearth Guardians.

History of public involvement in air permitting during the last 10 years: discussed below.

On March 12, 2021, AQB received comments on NSR application 7746M8 from Wildearth Guardians requesting a hearing. A hearing was granted on June 1, 2021. On July 16, 2021, AQB received a second set of comments also from Wildearth Guardians. Following the public hearing on October 25-26, 2021, the hearing officer issued the final order recommendation that the application for the air quality permit is granted, and the corresponding permit should be issued by the AQB. NSR permit 7746M8 was issued on February 11, 2022.

It is important for the AQB to incorporate the linguistic and communication needs of this community when conducting public outreach and participation activities. To help accomplish this, the AQB will provide information in English, in public comment notices, public meeting notices (if applicable), and other announcements (radio broadcasts, brochures, signs, postcards, etc.) and strive to make public participation efforts as inclusive as possible within AQB budget and time limitations.

Under normal circumstances the Hobbs NMED Field Office would serve as an access area for the AQB to leave hard copies of important documents and information about how to comment on this permit application, but due to Covid-19 restrictions to protect both the general public and public employees, materials will not be available in hard copy, but can be found on the AQB webpage (see Section 2.a above).

Page 4 of 5

4. Detailed actions and outreach activities the AQB Permitting Section will take to reach the affected public:

a. Overview

Based on the demographics report discussed in the PIP, the history of public involvement at the facility and the facility background, basic information about public involvement opportunities will be in English. This information will include how to request materials in Spanish or to speak with AQB staff through an interpreter. Further details about public participation for this activity are outlined below.

The AQB maintains information regarding this air quality permit application at the following locations:

- i. On the Air Quality Bureau website, see Section 2.a above. [Due to Covid-19 restrictions materials will not be available at ii and iii below but will be available on the website]
- ii. At the District Office listed in Section 1.b above.
- iii. At the main office location:

New Mexico Environment Department Air Quality Bureau 525 Camino de los Marquez, Suite 1 Santa Fe, New Mexico, 87505

b. Postal Mailing or E-Mailing of Notices to Persons on the Facility-Specific Mailing List

AQB regulations require notification to persons who have expressed interest in applications. The AQB maintains a mailing list that includes individuals interested in permit applications from particular facilities or geographic areas. Notifications may be sent through physical mail and/or an email.

The list also includes addresses within fifty kilometers of the boundary of other states, Bernalillo County, or a Class I area.

c. Notices in the State Newspaper and Local Newspapers

The public notice for this permit application will be published in English in the Legal Section of the Hobbs News Sun newspaper.

Website for this publication is: English: <u>http://www.hobbsnews.com/</u>

d. Mailing to the Governor or President of Indian Tribes, Pueblos or Nations

AQB regulations and the evaluation of the facility location and associated demographics, require notification to Tribes, Pueblos or Nations about this permit application for facilities located within a specified distance.

The Department does not do this notification for NSR permits. Notification to Indian Tribes, Pueblos or Nations within 10 miles is required from the applicant for the NSR.

e. Affected Local, State, or Federal Government Agencies, and Active Land Grants

AQB regulations require identifying and notifying local, state or federal government agencies about this permit application.

The following affected Local, State, or Federal Government Agencies will be notified by email: -US EPA Region VI, Elizabeth (Mary) Layton at <u>r6airpermits@epa.gov</u> & <u>layton.mary@epa.gov</u> -State of Texas at <u>AIRPERM@tceq.texas.gov</u>

There are no Tribal Lands, Colonias, or Land Grants within 4 miles of the facility.

f. Public Meeting Notices, Public Comment Notices, and Other Notices

AQB may hold public meetings, open houses, stakeholder meetings, and/or a formal hearing depending on the interest in the application. Based on historical information and the results of the initial screening, there is no public meeting planned at this time for this permit application. If it is determined that a public meeting will be required, notice will be provided to the community as follows:

- 1) Via a newspaper of general circulation in the area closest to the location of the facility.
- 2) Locations commonly frequented by the general public, such as a nearby post office, public library, or city hall.
- 3) All persons and organizations that have expressed interest and are on a list maintained by AQB.
- 4) Via a public service announcement to at least one radio or television station which serves the municipality or county in which the source is or is proposed to be located.
- 5) The notices will be translated for non-English speaking participants, if required.
- 6) The notices will include information for requesting accommodations for those with disabilities as listed in item 2b above.

AQB will locate an appropriate venue based on the availability to the community to access the meeting, and the specific needs of the affected community (e.g. size of community, community locations, impacts, etc.).

AQB may reschedule the meeting due to inclement weather. If rescheduled, AQB will provide as much advance notice as possible and reschedule for an appropriate time and date.

Meetings will be scheduled to make them as accessible and user-friendly as practical, considering work schedules, dinner hours and other community commitments. To the extent possible, the meeting will be held at a location that is local and convenient, and meet American with Disabilities Act (ADA) standards. In addition, whenever practical and appropriate, translators for limited-English speaking communities, or assistance for hearing-impaired individuals may be available. Information in public notices for a public meeting will adhere to AQB regulations, statutes and policies.

g. Public Comment Periods

AQB regulations require that all interested persons have thirty (30) days from the date the public notice is published to express an interest in writing in the permit application. If AQB receives written public comment before the end of the thirty (30) day public comment period, the analysis of the application will be made available for review for thirty (30) days on the Air Quality Bureau Website and at the NMED District office (address listed in Section 1.b above).

The PIP has been reviewed and approved by the AQB Bureau Chief.

For Liz Bisbey-Kuehn Bureau Chief Air Quality Bureau Date approved

Attachments: EJSCREEN Printout



EJSCREEN ACS Summary Report



Location: User-specified point center at 32.021944, -103.712500

Ring (buffer): 4-miles radius

Description: Zia Hills Central Facility

Summary of ACS Estimates	2015 - 2019
Population	3
Population Density (per sq. mile)	0
People of Color Population	1
% People of Color Population	23%
Households	2
Housing Units	3
Housing Units Built Before 1950	0
Per Capita Income	32,920
Land Area (sq. miles) (Source: SF1)	50.33
% Land Area	99%
Water Area (sq. miles) (Source: SF1)	0.40
% Water Area	1%
	2015 2010

	2015 - 2019 ACS Estimates	Percent	MOE (±)
Population by Race			
Total	3	100%	195
Population Reporting One Race	3	100%	270
White	3	97%	195
Black	0	0%	14
American Indian	0	2%	12
Asian	0	0%	14
Pacific Islander	0	0%	14
Some Other Race	0	1%	21
Population Reporting Two or More Races	0	0%	14
Total Hispanic Population	1	21%	175
Total Non-Hispanic Population	3		
White Alone	3	77%	106
Black Alone	0	0%	14
American Indian Alone	0	2%	12
Non-Hispanic Asian Alone	0	0%	14
Pacific Islander Alone	0	0%	14
Other Race Alone	0	0%	14
Two or More Races Alone	0	0%	14
Population by Sex			
Male	2	53%	87
Female	2	47%	124
Population by Age			
Age 0-4	1	18%	42
Age 0-17	1	24%	78
Age 18+	2	76%	99
Age 65+	1	22%	50

Data Note:
Detail may not sum to totals due to rounding.
Hispanic population can be of any race.

N/A means not available.
Source:
U.S. Census Bureau, American Community Survey (ACS) 2015 - 2019



EJSCREEN ACS Summary Report



Location: User-specified point center at 32.021944, -103.712500

Ring (buffer): 4-miles radius

Description: Zia Hills Central Facility

	2015 - 2019 ACS Estimates	Percent	MOE (±)
Population 25+ by Educational Attainment			
Total	2	100%	110
Less than 9th Grade	0	0%	36
9th - 12th Grade, No Diploma	0	18%	43
High School Graduate	1	26%	60
Some College, No Degree	1	35%	51
Associate Degree	0	17%	32
Bachelor's Degree or more	0	5%	43
Population Age 5+ Years by Ability to Speak English			
Total	3	100%	171
Speak only English	2	83%	128
Non-English at Home ¹⁺²⁺³⁺⁴	0	17%	106
¹ Speak English "very well"	0	5%	93
² Speak English "well"	0	8%	26
³ Speak English "not well"	0	4%	37
⁴ Speak English "not at all"	0	0%	21
³⁺⁴ Speak English "less than well"	0	4%	41
²⁺³⁺⁴ Speak English "less than very well"	0	12%	46
Linguistically Isolated Households [*]			
Total	0	100%	30
Speak Spanish	0	100%	28
Speak Other Indo-European Languages	0	0%	14
Speak Asian-Pacific Island Languages	0	0%	14
Speak Other Languages	0	0%	14
Households by Household Income			
Household Income Base	2	100%	59
< \$15,000	0	15%	22
\$15,000 - \$25,000	0	5%	16
\$25,000 - \$50,000	0	11%	33
\$50,000 - \$75,000	0	15%	45
\$75,000 +	1	55%	56
Occupied Housing Units by Tenure			
Total	2	100%	59
Owner Occupied	- 2	72%	50
Renter Occupied	-	28%	36
Employed Population Age 16+ Years		2070	30
Total	3	100%	116
In Labor Force	1	51%	84
Civilian Unemployed in Labor Force	0	1%	27
Not In Labor Force	1	49%	87

DataNote:Datail may not sum to totals due to rounding.Hispanic population can be of anyrace.N/Ameans not available.Source:U.S. Census Bureau, American Community Survey (ACS)*Households in which no one 14 and over speaks English "very well" or speaks English only.



EJSCREEN ACS Summary Report



Location: User-specified point center at 32.021944, -103.712500

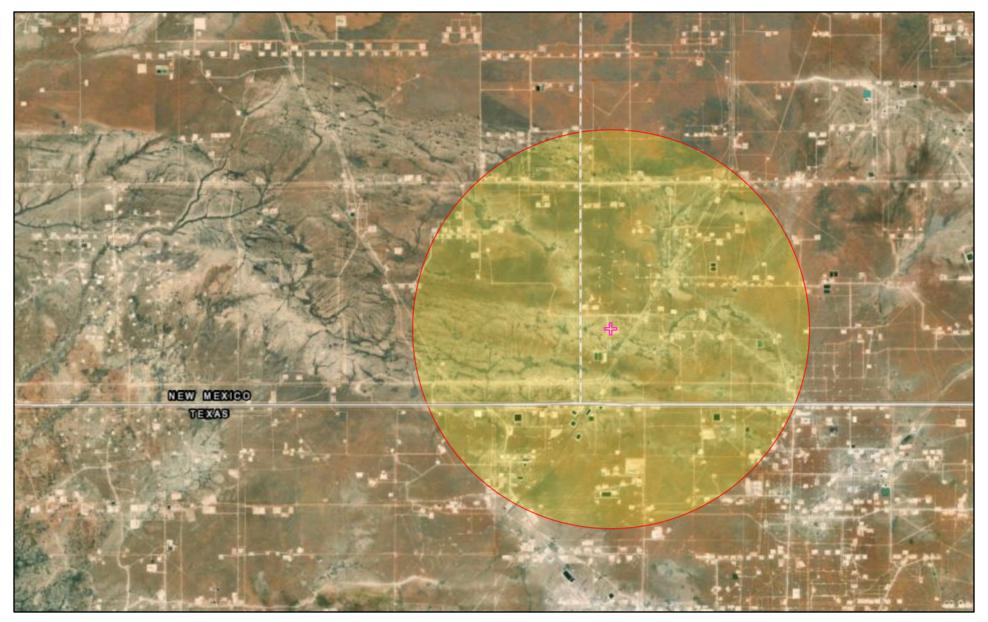
Ring (buffer): 4-miles radius

Description: Zia Hills Central Facility

	2015 - 2019 ACS Estimates	Percent	MOE (±
opulation by Language Spoken at Home [*]			
otal (persons age 5 and above)	N/A	N/A	N/A
English	N/A	N/A	N/A
Spanish	N/A	N/A	N/A
French	N/A	N/A	N/A
French Creole	N/A	N/A	N/A
Italian	N/A	N/A	N//
Portuguese	N/A	N/A	N//
German	N/A	N/A	N/.
Yiddish	N/A	N/A	N/
Other West Germanic	N/A	N/A	N/
Scandinavian	N/A	N/A	N/
Greek	N/A	N/A	N/
Russian	N/A	N/A	N/
Polish	N/A	N/A	N/
Serbo-Croatian	N/A	N/A	N/
Other Slavic	N/A	N/A	N/
Armenian	N/A	N/A	N/
Persian	N/A	N/A	N/
Gujarathi	N/A	N/A	N/
Hindi	N/A	N/A	N/
Urdu	N/A	N/A	N/
Other Indic	N/A	N/A	N/
Other Indo-European	N/A	N/A	N/
Chinese	N/A	N/A	N/
Japanese	N/A	N/A	N/
Korean	N/A	N/A	N/
Mon-Khmer, Cambodian	N/A	N/A	N/
Hmong	N/A	N/A	N/
Thai	N/A	N/A	N/
Laotian	N/A	N/A	N/
Vietnamese	N/A	N/A	N/
Other Asian	N/A	N/A	N/
Tagalog	N/A	N/A	N/
Other Pacific Island	N/A	N/A	N/
Navajo	N/A	N/A	N/
Other Native American	N/A	N/A	N/
Hungarian	N/A N/A	N/A	N/
Arabic	N/A	N/A	N/
Hebrew	N/A	N/A	N/
African	N/A	N/A	N/
Other and non-specified	N/A	N/A	N/
Total Non-English	N/A N/A	N/A	N/

Data Note: Detail may not sum to totals due to rounding. Hispanic popultion can be of any race. N/A meansnot available. **Source:** U.S. Census Bureau, American Community Survey (ACS) 2015 - 2019. *Population by Language Spoken at Home is available at the census tract summary level and up.

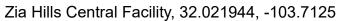
4-mile radius-Zia Hills Central Facility, 32.021944, -103.7125




9/8/2022



City Boundary





Esri, HERE, Garmin, Earthstar Geographics, EPA OEI

NM Atlas Map: Zia Hills Central Facility

Latitude: 32.021944 Longitude: -103.7125

