

MICHELLE LUJAN GRISHAM GOVERNOR JAMES C. KENNEY CABINET SECRETARY

#### PUBLIC INVOLVEMENT PLAN (PIP)

#### Air Quality Bureau Air Permit Application

Version 11.28.22

Date: 12/05/2022, revised 1/17/2023 Applicant: City of Clovis Facility Name: Clovis Regional Solid Waste Facility Landfill (CRSWF) Air Quality Permit Application Number: P199LR4 Location: Approximately 2.5 miles southeast of Clovis, Curry County, New Mexico. Latitude: 34.3829 Longitude: -103.170053

1. Overview of Air Quality Bureau's plan of action for addressing the community's needs and concerns for processing Air Quality Permit Applications:

The New Mexico Environment Department (Department), Air Quality Bureau (AQB) developed this Public Involvement Plan (PIP) for the processing of air quality permit applications in accordance with the requirements at 20.2.70 NMAC for this facility. This air quality regulation does require public participation outreach throughout different stages of the permitting process. The AQB will meet the public participation requirements by following this PIP, which includes all applicable policy, regulatory and statutory public participation requirements.

In developing this PIP, community participation needs for this permitting action were assessed to ensure appropriate promotion of public outreach by identifying whether there is a combination of environmental and demographic factors (i.e., low income community, minority community, limited English proficiency individuals, Linguistically Isolated Households, etc.) that may impact public participation. This assessment identifies community outreach needs and provides for public access opportunities above and beyond statutorily mandated requirements, and underscores the provision of adequate public access to information about this permit application.

As much as possible, public participation and informational activities related to this permit application will be held within the regulatory timelines outlined below.

a. AQB regulations at 20.2.70 NMAC require that the application must be ruled complete or incomplete no more than 60 days after receipt. The AQB will publish a public notice for this application in a newspaper of general circulation in the area closest to the location of the facility, when the draft permit is issued for comment. See section 4.c below for more information.

The public notice contains a paragraph in Spanish directing Spanish speaking interested parties to call the AQB at (505) 629-3395 to speak to Spanish speaking staff for additional information regarding this permitting action.

b. Normally the AQB would provide a copy of the public notice, the air quality permit application, and this PIP to the **Clovis** NMED field office, but due to current Covid-19 access restrictions for protection of both public employees and the protection of the general public these materials are instead available on the NMED website (see section 2.a).

- c. AQB regulations require that the public notice be sent to interested parties maintained on a mailing list. See Section 4.b below for more information.
- d. AQB regulations require that the public notice be sent to the "affected programs" as defined at 20.2.70 NMAC. See Section 4.e below for more information.
- e. In accordance with the evaluation of the site location and associated demographics, no additional means for disseminating information are planned at this time.
- f. Public notice shall be followed by a 30-day public comment period that starts on the day that the notice is published in the newspaper. See Section 4.g below for details.
- g. AQB regulations require that the permit must be issued, issued subject to conditions, or denied within eighteen (18) months after the department deems the application administratively complete.

#### 2. Contact list of AQB staff with phone numbers and email addresses:

a. AQB contact for questions about this application or PIP (included in public notices and outreach materials):

Miranda Baldwin New Mexico Environment Department Air Quality Bureau 525 Camino de los Marquez, Suite 1 Santa Fe, New Mexico, 87505 505-629-2576 <u>Miranda.baldwin1@env.nm.gov</u>

Electronic copies will be available at the following link, which will be included in public notices and outreach materials as appropriate: <u>https://www.env.nm.gov/public-notices/</u>.

#### b. Non-English Language Speaker Assistance and Accommodations

The AQB may hold public meetings, open houses, stakeholder meetings, and/or a formal hearing depending on the interest in the application. Language assistance services may be arranged for translation of documents for meetings, for translators during meetings and for obtaining services for persons with disabilities. A phone-based interpretation service may be available for languages other than English.

#### 3. Description of the community/stakeholder groups:

To provide for adequate public participation opportunities and meaningful involvement of persons regarding this permit application and to address potential or existing environmental justice areas, the affected communities must first be identified, informed about proposed environmental actions affecting the community, and invited to share their comments and concerns. The EJSCREEN tool developed by the U.S. Environmental Protection Agency (EPA) helps identify communities that are low income and minority populations that may benefit from a variety of approaches for notification and outreach communication.

Using the 4-mile radius from the facility, the results of the EJScreen ACS Summary Report (attached) are listed in the table below. [https://ejscreen.epa.gov/mapper/]

Population and Income Data			
Total Population:	1,509	Per capita income of community (2016-2020):	\$23,816
People of Color Population, %:	76%	US Per Capita Income*:	\$37,638
Total number of households:	545	Total Number (and Percent) of Linguistically Isolated Households:	25 (4.6%)

\*US Per Capita Income 2017-2021; <u>https://www.census.gov/quickfacts/fact/table/US/INC910219</u>

Population by Race, %		Population by Ability to Speak English, %
White	87%	Speak Only English 68%
Black	0%	Non-English at Home 32%
American Indian	6%	Speak English "very well" 23%
Asian	0%	Speak English "well" 4%
Pacific Islander	0%	Speak English "not well" 2%
Some Other Race	1%	Speak English "not at all" 3%
Two or More Races	7%	Speak English "less than very well" 9%

Linguistically Isolated Household Details, %		List other Languages (if applicable)	
Speak Spanish	100%		
Speak Other Indo-European Languages	N/A		
Speak Asian Pacific Island Languages	N/A		
Speak Other Languages	N/A		

\*N/A = Not Applicable because there are no linguistically isolated households

In addition, the following community or stakeholder groups have been identified: none.

History of public involvement in air permitting during the last 10 years: none.

It is important for the AQB to incorporate the linguistic and communication needs of this community when conducting public outreach and participation activities. To help accomplish this, the AQB will provide information in English, in public comment notices, public meeting notices (if applicable), and other announcements (radio broadcasts, brochures, signs, postcards, etc.) and strive to make public participation efforts as inclusive as possible within AQB budget and time limitations.

Under normal circumstances the Clovis NMED Field Office would serve as an access area for the AQB to leave hard copies of important documents and information about how to comment on this permit application, but due to Covid-19 restrictions to protect both the general public and public employees, materials will not be available in hard copy, but can be found on the AQB webpage (see Section 2.a above).

- 4. Detailed actions and outreach activities the AQB Permitting Section will take to reach the affected public:
  - a. Overview

Based on the demographics report discussed in the PIP, the history of public involvement at the facility and the facility background, basic information about public involvement opportunities will be in English. This information will include how to request materials in Spanish or to speak with AQB staff through an interpreter. Further details about public participation for this activity are outlined below.

# The AQB maintains information regarding this air quality permit application at the following locations:

- i. On the Air Quality Bureau website, see Section 2.a above. [Due to Covid-19 restrictions materials will not be available at ii and iii below but will be available on the website]:
- ii. At the District Office listed in Section 1.b above.
- iii. At the main office location:

New Mexico Environment Department Air Quality Bureau 525 Camino de los Marquez, Suite 1 Santa Fe, New Mexico, 87505

#### b. Postal Mailing or E-Mailing of Notices to Persons on the Facility-Specific Mailing List

AQB regulations require notification to persons who have expressed interest in applications. The AQB maintains a mailing list that includes individuals interested in permit applications from particular facilities or geographic areas. Notifications may be sent through physical mail and/or an email.

The list also includes addresses of states, local air pollution control programs, and Indian tribes and pueblos, that are within 50 miles of the source.

#### c. Notices in the State Newspaper and Local Newspapers

The public notice for this permit application will be published in English in the Legal Section of the Eastern NM News newspaper.

The Eastern NM News: English: <u>http://www.easternnewmexiconews.com/</u>

#### d. Mailing to the Governor or President of Indian Tribes, Pueblos or Nations

AQB regulations and the evaluation of the facility location and associated demographics, require notification to Tribes, Pueblos or Nations about this permit application for facilities located within a specified distance.

There are no Tribes, Pueblos, or Nations within 50 miles of this facility.

#### e. Affected Local, State, or Federal Government Agencies, and Active Land Grants

AQB regulations require identifying and notifying local, state or federal government agencies about this permit application.

The following affected Local, State, or Federal Government Agencies will be notified by email:

- 1. US EPA Region VI, Elizabeth (Mary) Layton at <u>r6airpermits@epa.gov</u> & <u>layton.mary@epa.gov</u>
- 2. State of Texas at <u>AIRPERM@tceq.texas.gov</u>

There are no Tribal Lands or Land Grants within 4 miles of the facility.

The following agency is notified for the Colonias' of Loving and Malaga that are within the 4-mile radius.

Southeastern NM Economic Development District, District 6 1600 Se. Main Street, Suite D Roswell, New Mexico, 88203 505-624-6131 or <u>mburr@snmedd.com</u>

#### f. Public Meeting Notices, Public Comment Notices, and Other Notices

AQB may hold public meetings, open houses, stakeholder meetings, and/or a formal hearing depending on the interest in the application. Based on historical information and the results of the initial screening, there is no public meeting planned at this time for this permit application. If it is determined that a public meeting will be required, notice will be provided to the community as follows:

- 1) Via a newspaper of general circulation in the area closest to the location of the facility.
- 2) Locations commonly frequented by the general public, such as a nearby post office, public library, or city hall.
- 3) All persons and organizations that have expressed interest and are on a list maintained by AQB.
- 4) Via a public service announcement to at least one radio or television station which serves the municipality or county in which the source is or is proposed to be located.
- 5) The notices will be translated for non-English speaking participants, if required.
- 6) The notices will include information for requesting accommodations for those with disabilities as listed in item 2b above.

AQB will locate an appropriate venue based on the availability to the community to access the meeting, and the specific needs of the affected community (e.g. size of community, community locations, impacts, etc.).

AQB may reschedule the meeting due to inclement weather. If rescheduled, AQB will provide as much advance notice as possible and reschedule for an appropriate time and date.

Meetings will be scheduled to make them as accessible and user-friendly as practical, considering work schedules, dinner hours and other community commitments. To the extent possible, the meeting will be held at a location that is local and convenient, and meet American with Disabilities Act (ADA) standards. In addition, whenever practical and appropriate, translators for limited-English speaking communities, or assistance for hearing-impaired individuals may be available. Information in public notices for a public meeting will adhere to AQB regulations, statutes and policies.

#### g. Public Comment Periods

AQB regulations require that thirty (30) days shall be provided for public and affected program comment on the draft permit.

The PIP has been reviewed and approved by the AQB Bureau Chief.

For Liz Bisbey-Kuehn Bureau Chief Air Quality Bureau Attachments: EJSCREEN Printout Date approved



## **EJSCREEN ACS Summary Report**



Location: User-specified point center at 32.255246, -104.044468

Ring (buffer): 4-miles radius

Description: MPC - Ray State Slot 3 Facility (8793M2)

Summary of ACS Estimates	2016 - 2020
Population	1,509
Population Density (per sq. mile)	33
People of Color Population	1,150
% People of Color Population	76%
Households	545
Housing Units	711
Housing Units Built Before 1950	106
Per Capita Income	23,816
Land Area (sq. miles) (Source: SF1)	45.73
% Land Area	99%
Water Area (sq. miles) (Source: SF1)	0.42
% Water Area	1%

	2016 - 2020 ACS Estimates	Percent	MOE (±)
Population by Race			
Total	1,509	100%	310
Population Reporting One Race	1,409	93%	462
White	1,311	87%	269
Black	0	0%	13
American Indian	87	6%	130
Asian	0	0%	13
Pacific Islander	0	0%	13
Some Other Race	12	1%	24
Population Reporting Two or More Races	100	7%	86
Total Hispanic Population	1,063	70%	245
Total Non-Hispanic Population	446		
White Alone	359	24%	196
Black Alone	0	0%	13
American Indian Alone	87	6%	130
Non-Hispanic Asian Alone	0	0%	13
Pacific Islander Alone	0	0%	13
Other Race Alone	0	0%	13
Two or More Races Alone	0	0%	13
Population by Sex			
Male	752	50%	199
Female	757	50%	215
Population by Age			
Age 0-4	137	9%	87
Age 0-17	412	27%	133
Age 18+	1,096	73%	160
Age 65+	249	16%	93

Data Note:
Detail may not sum to totals due to rounding.
Hispanic population can be of any race.

N/A means not available.
Source:
U.S. Census Bureau, American Community Survey (ACS) 2016 - 2020



### **EJSCREEN ACS Summary Report**



Location: User-specified point center at 32.255246, -104.044468

Ring (buffer): 4-miles radius

Description: MPC - Ray State Slot 3 Facility (8793M2)

	2016 - 2020 ACS Estimates	Percent	MOE (±)
Population 25+ by Educational Attainment			
Total	955	100%	168
Less than 9th Grade	52	5%	31
9th - 12th Grade, No Diploma	149	16%	53
High School Graduate	342	36%	65
Some College, No Degree	244	26%	83
Associate Degree	86	9%	38
Bachelor's Degree or more	82	9%	85
Population Age 5+ Years by Ability to Speak English			
Total	1,372	100%	258
Speak only English	928	68%	196
Non-English at Home <sup>1+2+3+4</sup>	445	32%	166
<sup>1</sup> Speak English "very well"	316	23%	157
<sup>2</sup> Speak English "well"	55	4%	42
<sup>3</sup> Speak English "not well"	28	2%	24
<sup>4</sup> Speak English "not at all"	46	3%	39
<sup>3+4</sup> Speak English "less than well"	74	5%	44
<sup>2+3+4</sup> Speak English "less than very well"	129	9%	51
Linguistically Isolated Households*			
Total	25	100%	23
Speak Spanish	25	100%	19
Speak Other Indo-European Languages	0	0%	13
Speak Asian-Pacific Island Languages	0	0%	13
Speak Other Languages	0	0%	13
Households by Household Income			
Household Income Base	545	100%	94
< \$15,000	88	16%	44
\$15,000 - \$25,000	72	13%	35
\$25,000 - \$50,000	108	20%	76
\$50,000 - \$75,000	103	19%	45
\$75,000 +	174	32%	51
Occupied Housing Units by Tenure			
Total	545	100%	94
Owner Occupied	378	69%	90
Renter Occupied	167	31%	59
Employed Population Age 16+ Years			
Total	1,173	100%	226
In Labor Force	599	51%	160
Civilian Unemployed in Labor Force	28	2%	23
Not In Labor Force	574	49%	135

DataNote:Datail may not sum to totals due to rounding.Hispanic population can be of anyrace.N/Ameans not available.Source:U.S. Census Bureau, American Community Survey (ACS)\*Households in which no one 14 and over speaks English "very well" or speaks English only.



## **EJSCREEN ACS Summary Report**



Location: User-specified point center at 32.255246, -104.044468

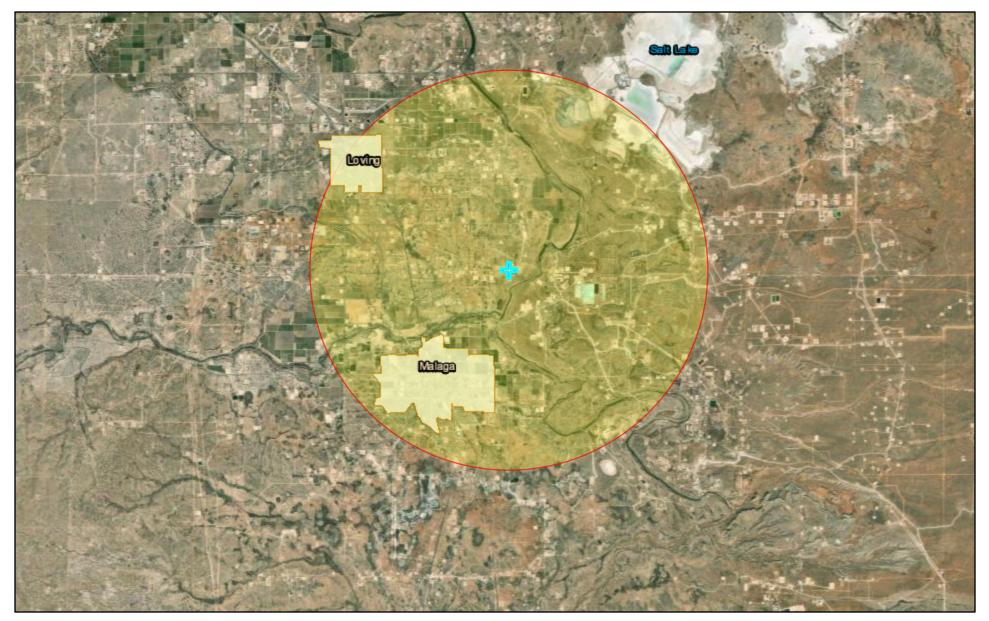
Ring (buffer): 4-miles radius

Description: MPC - Ray State Slot 3 Facility (8793M2)

	2016 - 2020 ACS Estimates	Percent	MOE (±)
Population by Language Spoken at Home*			
Total (persons age 5 and above)	1,139	100%	333
English	797	70%	266
Spanish	316	28%	181
French, Haitian, or Cajun	0	0%	13
German or other West Germanic	0	0%	13
Russian, Polish, or Other Slavic	0	0%	13
Other Indo-European	0	0%	13
Korean	0	0%	13
Chinese (including Mandarin, Cantonese)	0	0%	13
Vietnamese	0	0%	13
Tagalog (including Filipino)	0	0%	13
Other Asian and Pacific Island	0	0%	13
Arabic	0	0%	13
Other and Unspecified	25	2%	46
Total Non-English	341	30%	426

**Data Note:** Detail may not sum to totals due to rounding. Hispanic popultion can be of any race. N/A meansnot available. **Source:** U.S. Census Bureau, American Community Survey (ACS) 2016 - 2020. \*Population by Language Spoken at Home is available at the census tract summary level and up.

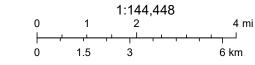
## Clovis (City of) Public Works - Clovis Regional Solid Waste Facility Landfill 4 mile radius



#### 1/10/2023

ᠿ

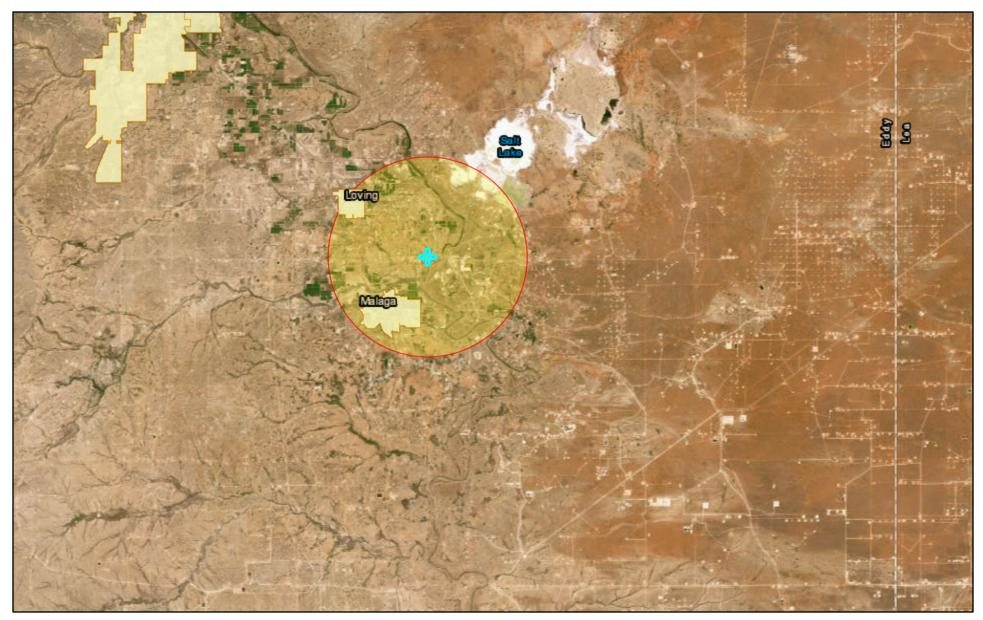
Clovis (City of) Public Works - Clovis Regional Solid Waste Facility Landfill



Esri, HERE, Garmin, Earthstar Geographics, EPA OEI

- City Boundary
- Urbanized Areas


## Clovis (City of) Public Works - Clovis Regional Solid Waste Facility Landfill 4 mile radius



#### 1/10/2023

♣

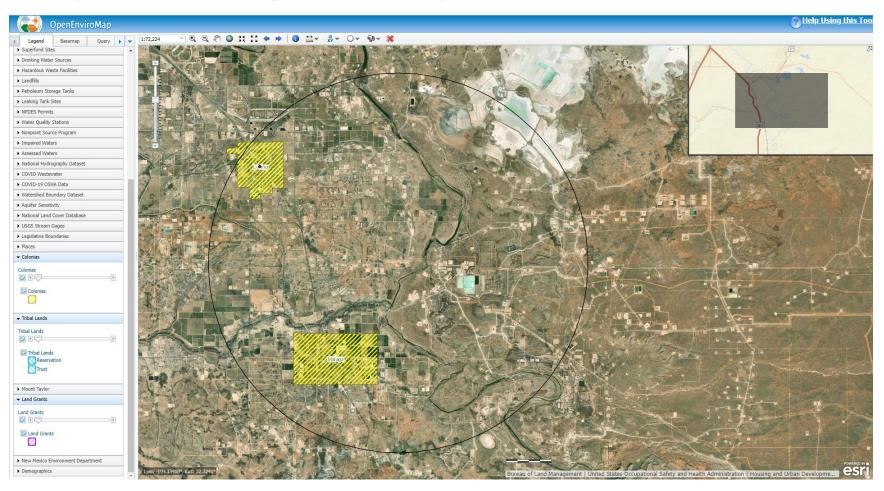
Clovis (City of) Public Works - Clovis Regional Solid Waste Facility Landfill



Esri, HERE, Garmin, Earthstar Geographics, EPA OEI

Urbanized Areas

**City Boundary** 



### Clovis (City of) Public Works - Clovis Regional Solid Waste Facility Landfill (4-mile radius) : - 32.255247, 104.044468