

PUBLIC INVOLVEMENT PLAN (PIP)

Air Quality Bureau Air Permit Application

Version02.17.23

Date: May 8, 2023

Applicant: Enterprise Products Operating LLC

Facility Name: Manzanares Offload Station (Formerly known as Manzanares Compressor Station)

Air Quality Permit Application Number: P272R1

Location: This facility is located approximately 5 miles South of Navajo Dam, in San Juan County, New

Mexico.

Latitude: 36.747778 Longitude: -107.675556

1. Overview of Air Quality Bureau's plan of action for addressing the community's needs and concerns for processing Air Quality Permit Applications:

The New Mexico Environment Department (Department), Air Quality Bureau (AQB) developed this Public Involvement Plan (PIP) for the processing of air quality permit applications in accordance with the requirements at 20.2.70 NMAC for this facility. This air quality regulation does require public participation outreach throughout different stages of the permitting process. The AQB will meet the public participation requirements by following this PIP, which includes all applicable policy, regulatory and statutory public participation requirements.

In developing this PIP, community participation needs for this permitting action were assessed to ensure appropriate promotion of public outreach by identifying whether there is a combination of environmental and demographic factors (i.e., low income community, minority community, limited English proficiency individuals, Linguistically Isolated Households, etc.) that may impact public participation. This assessment identifies community outreach needs and provides for public access opportunities above and beyond statutorily mandated requirements, and underscores the provision of adequate public access to information about this permit application.

As much as possible, public participation and informational activities related to this permit application will be held within the regulatory timelines outlined below.

- a. AQB regulations at 20.2.70 NMAC require that the application must be ruled complete or incomplete no more than 60 days after receipt. The AQB will publish a public notice for this application in a newspaper of general circulation in the area closest to the location of the facility, when the draft permit is issued for comment. See section 4.c below for more information.
 - The public notice contains a paragraph in Spanish directing Spanish speaking interested parties to call the AQB at (505) 629-3395 to speak to Spanish speaking staff for additional information regarding this permitting action.
- b. Normally the AQB would provide a copy of the public notice, the air quality permit application, and this PIP to the Farmington NMED field office, but currently these materials are instead available on the NMED website (see section 2.a).

- c. AQB regulations require that the public notice be sent to interested parties maintained on a mailing list. See Section 4.b below for more information.
- d. AQB regulations require that the public notice be sent to the "affected programs" as defined at 20.2.70 NMAC. See Section 4.e below for more information.
- e. In accordance with the evaluation of the site location and associated demographics, no additional means for disseminating information are planned at this time.
- f. Public notice shall be followed by a 30-day public comment period that starts on the day that the notice is published in the newspaper. See Section 4.g below for details.
- g. AQB regulations require that the permit must be issued, issued subject to conditions, or denied within eighteen (18) months after the department deems the application administratively complete.

2. Contact list of AQB staff with phone numbers and email addresses:

a. AQB contact for questions about this application or PIP (included in public notices and outreach materials):

Julia Kuhn
New Mexico Environment Department
Air Quality Bureau
525 Camino de los Marquez, Suite 1
Santa Fe, New Mexico, 87505
505-629-2893
Julia.Kuhn@env.nm.gov

Electronic copies will be available at the following link, which will be included in public notices and outreach materials as appropriate: https://www.env.nm.gov/public-notices/.

b. Non-English Language Speaker Assistance and Accommodations

The AQB may hold public meetings, open houses, stakeholder meetings, and/or a formal hearing depending on the interest in the application. Language assistance services may be arranged for translation of documents for meetings, for translators during meetings and for obtaining services for persons with disabilities. A phone-based interpretation service may be available for languages other than English.

3. Description of the community/stakeholder groups:

To provide for adequate public participation opportunities and meaningful involvement of persons regarding this permit application and to address potential or existing environmental justice areas, the affected communities must first be identified, informed about proposed environmental actions affecting the community, and invited to share their comments and concerns. The EJSCREEN tool developed by the U.S. Environmental Protection Agency (EPA) helps identify communities that are low income and minority populations that may benefit from a variety of approaches for notification and outreach communication.

Using the 4-mile radius from the facility, the results of the EJScreen ACS Summary Report (attached) are listed in the table below. [https://ejscreen.epa.gov/mapper/]

Population and Income Data				
Total Population:	137	Per capita income of community (2016-2020):	\$21,922	
People of Color Population, %:	46	US Per Capita Income*:	\$37,638	
Total number of households:	91	Total Number (and Percent) of Linguistically Isolated Households:	1 (1.1%)	

^{*}US Per Capita Income 2017-2021; https://www.census.gov/quickfacts/fact/table/US/INC910219

Population by Race, %		Population by Ability to Speak Engl	Population by Ability to Speak English, %		
White	77	Speak Only English	76		
Black	3	Non-English at Home	24		
American Indian	5	Speak English "very well"	22		
Asian	0	Speak English "well"	2		
Pacific Islander	0	Speak English "not well"	1		
Some Other Race	7	Speak English "not at all"	0		
Two or More Races	8	Speak English "less than very well"	3		

Linguistically Isolated Household Details, %		List other Languages (if applicable)
Speak Spanish	88	///////////////////////////////////////
Speak Other Indo-European Languages	0	
Speak Asian Pacific Island Languages	0	
Speak Other Languages	12	

In addition, the following community or stakeholder groups have been identified: WildEarth Guardians.

History of public involvement in air permitting during the last 10 years: none.

It is important for the AQB to incorporate the linguistic and communication needs of this community when conducting public outreach and participation activities. To help accomplish this, the AQB will provide information in English, in public comment notices, public meeting notices (if applicable), and other announcements (radio broadcasts, brochures, signs, postcards, etc.) and strive to make public participation efforts as inclusive as possible within AQB budget and time limitations.

Under normal circumstances the Farmington NMED Field Office would serve as an access area for the AQB to leave hard copies of important documents and information about how to comment on this permit application, however materials will not be available in hard copy, but can be found on the AQB webpage (see Section 2.a above).

4. Detailed actions and outreach activities the AQB Permitting Section will take to reach the affected public:

a. Overview

Based on the demographics report discussed in the PIP, the history of public involvement at the facility and the facility background, basic information about public involvement opportunities will be

in English. This information will include how to request materials in Spanish or to speak with AQB staff through an interpreter. Further details about public participation for this activity are outlined below.

The AQB maintains information regarding this air quality permit application at the following locations:

- i. On the Air Quality Bureau website, see Section 2.a above. [materials will not be available at ii and iii below but will be available on the website]:
- ii. At the District Office listed in Section 1.b above.
- iii. At the main office location:

New Mexico Environment Department Air Quality Bureau 525 Camino de los Marquez, Suite 1 Santa Fe, New Mexico, 87505

b. Postal Mailing or E-Mailing of Notices to Persons on the Facility-Specific Mailing List

AQB regulations require notification to persons who have expressed interest in applications. The AQB maintains a mailing list that includes individuals interested in permit applications from particular facilities or geographic areas. Notifications may be sent through physical mail and/or an email.

The list also includes addresses of states, local air pollution control programs, and Indian tribes and pueblos, that are within 50 miles of the source.

c. Notices in the State Newspaper and Local Newspapers

The public notice for this permit application will be published in English in the Legal Section of the Farmington Daily Times newspaper.

Website for this publication is: Farmington Daily Times, http://www.daily-times.com/

d. Mailing to the Governor or President of Indian Tribes, Pueblos or Nations

AQB regulations and the evaluation of the facility location and associated demographics, require notification to Tribes, Pueblos or Nations about this permit application for facilities located within a specified distance.

Email notification will be sent to the air/environment program contacts at the Tribes, Pueblos and/or Nations listed below:

Karena Castillo
Jicarilla Apache Nation - Environmental Protection Office
Environmental Protection Office
PO Box 507
Dulce, NM 87528
karena_cstll@yahoo.com

e. Affected Local, State, or Federal Government Agencies, and Active Land Grants

AQB regulations require identifying and notifying local, state or federal government agencies about this permit application.

The following affected Local, State, or Federal Government Agencies will be notified by email: US EPA Region VI, Elizabeth (Mary) Layton at r6airpermits@epa.gov layton.mary@epa.gov

Title V Supervisor – State of Colorado cdphe_apcd_title_v@state.co.us

There are no Tribal Lands, Colonias, or Land Grants within 4 miles of the facility.

f. Public Meeting Notices, Public Comment Notices, and Other Notices

AQB may hold public meetings, open houses, stakeholder meetings, and/or a formal hearing depending on the interest in the application. Based on historical information and the results of the initial screening, there is no public meeting planned at this time for this permit application. If it is determined that a public meeting will be required, notice will be provided to the community as follows:

- 1) Via a newspaper of general circulation in the area closest to the location of the facility.
- 2) Locations commonly frequented by the general public, such as a nearby post office, public library, or city hall.
- 3) All persons and organizations that have expressed interest and are on a list maintained by AQB.
- 4) Via a public service announcement to at least one radio or television station which serves the municipality or county in which the source is or is proposed to be located.
- 5) The notices will be translated for non-English speaking participants, if required.
- 6) The notices will include information for requesting accommodations for those with disabilities as listed in item 2b above.

AQB will locate an appropriate venue based on the availability to the community to access the meeting, and the specific needs of the affected community (e.g. size of community, community locations, impacts, etc.).

AQB may reschedule the meeting due to inclement weather. If rescheduled, AQB will provide as much advance notice as possible and reschedule for an appropriate time and date.

Meetings will be scheduled to make them as accessible and user-friendly as practical, considering work schedules, dinner hours and other community commitments. To the extent possible, the meeting will be held at a location that is local and convenient, and meet American with Disabilities Act (ADA) standards. In addition, whenever practical and appropriate, translators for limited-English speaking communities, or assistance for hearing-impaired individuals may be available. Information in public notices for a public meeting will adhere to AQB regulations, statutes and policies.

g. Public Comment Periods

AQB regulations require that thirty (30) days shall be provided for public and affected program comment on the draft permit.

The PIP has been reviewed and approved by the AQB Bureau Chief.

For Liz Bisbey-Kuehn Date approved
Bureau Chief
Air Quality Bureau

Attachments: EJSCREEN Printout



EJSCREEN ACS Summary Report



Location: User-specified point center at 36.747778, -107.675556

Ring (buffer): 4-miles radius

Description: Manzanares Offload Station

Summary of ACS Estimates	2016 - 2020
Population	137
Population Density (per sq. mile)	2
People of Color Population	63
% People of Color Population	46%
Households	91
Housing Units	129
Housing Units Built Before 1950	6
Per Capita Income	21,922
Land Area (sq. miles) (Source: SF1)	68.38
% Land Area	99%
Water Area (sq. miles) (Source: SF1)	0.43
% Water Area	1%

70 Trace: 7 trea			
	2016 - 2020 ACS Estimates	Percent	MOE (±)
Population by Race			
Total	137	100%	827
Population Reporting One Race	126	92%	1,256
White	106	77%	251
Black	4	3%	74
American Indian	6	5%	326
Asian	0	0%	85
Pacific Islander	0	0%	13
Some Other Race	9	7%	507
Population Reporting Two or More Races	11	8%	180
Total Hispanic Population	51	37%	629
Total Non-Hispanic Population	87		
White Alone	74	54%	253
Black Alone	0	0%	41
American Indian Alone	6	5%	315
Non-Hispanic Asian Alone	0	0%	85
Pacific Islander Alone	0	0%	13
Other Race Alone	1	1%	13
Two or More Races Alone	5	4%	128
Population by Sex			
Male	68	49%	185
Female	70	51%	809
Population by Age			
Age 0-4	4	3%	59
Age 0-17	22	16%	106
Age 18+	115	84%	391
Age 65+	34	25%	207

May 08, 2023



EJSCREEN ACS Summary Report



Location: User-specified point center at 36.747778, -107.675556

Ring (buffer): 4-miles radius

Description: Manzanares Offload Station

	2016 - 2020 ACS Estimates	Percent	MOE (±)
Population 25+ by Educational Attainment			
Total	112	100%	829
Less than 9th Grade	0	0%	74
9th - 12th Grade, No Diploma	6	5%	100
High School Graduate	45	40%	499
Some College, No Degree	22	19%	107
Associate Degree	19	17%	103
Bachelor's Degree or more	20	18%	264
Population Age 5+ Years by Ability to Speak English			
Total	134	100%	825
Speak only English	101	76%	327
Non-English at Home ¹⁺²⁺³⁺⁴	33	24%	468
¹ Speak English "very well"	29	22%	264
² Speak English "well"	2	2%	385
³ Speak English "not well"	2	1%	70
⁴Speak English "not at all"	0	0%	13
3+4Speak English "less than well"	2	1%	70
²⁺³⁺⁴ Speak English "less than very well"	4	3%	391
Linguistically Isolated Households*			
Total	1	100%	28
Speak Spanish	1	88%	13
Speak Other Indo-European Languages	0	0%	13
Speak Asian-Pacific Island Languages	0	0%	13
Speak Other Languages	0	12%	25
Households by Household Income			
Household Income Base	91	100%	211
< \$15,000	10	11%	130
\$15,000 - \$25,000	7	7%	50
\$25,000 - \$50,000	28	31%	120
\$50,000 - \$75,000	19	21%	73
\$75,000 +	28	31%	78
Occupied Housing Units by Tenure		3.70	
Total	91	100%	211
Owner Occupied	83	90%	211
Renter Occupied	9	10%	50
Employed Population Age 16+ Years	9	1070	30
Total	118	100%	830
In Labor Force	71	60%	204
Civilian Unemployed in Labor Force	10	8%	79
Not In Labor Force	47	40%	821
		.0,0	V_ 1

Data Note: Datail may not sum to totals due to rounding. Hispanic population can be of anyrace.

N/A means not available. **Source:** U.S. Census Bureau, American Community Survey (ACS)

May 08, 2023 2/3

^{*}Households in which no one 14 and over speaks English "very well" or speaks English only.



EJSCREEN ACS Summary Report



Location: User-specified point center at 36.747778, -107.675556

Ring (buffer): 4-miles radius

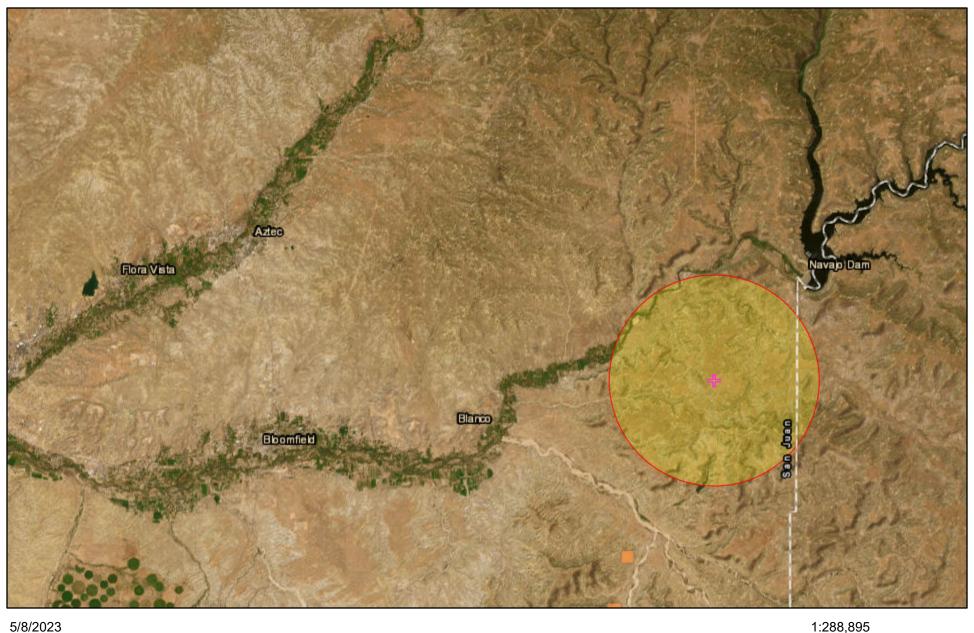
Description: Manzanares Offload Station

	2016 - 2020 ACS Estimates	Percent	MOE (±)
Population by Language Spoken at Home*			
Total (persons age 5 and above)	N/A	N/A	N/A
English	N/A	N/A	N/A
Spanish	N/A	N/A	N/A
French, Haitian, or Cajun	N/A	N/A	N/A
German or other West Germanic	N/A	N/A	N/A
Russian, Polish, or Other Slavic	N/A	N/A	N/A
Other Indo-European	N/A	N/A	N/A
Korean	N/A	N/A	N/A
Chinese (including Mandarin, Cantonese)	N/A	N/A	N/A
Vietnamese	N/A	N/A	N/A
Tagalog (including Filipino)	N/A	N/A	N/A
Other Asian and Pacific Island	N/A	N/A	N/A
Arabic	N/A	N/A	N/A
Other and Unspecified	N/A	N/A	N/A
Total Non-English	N/A	N/A	N/A

Data Note: Detail may not sum to totals due to rounding. Hispanic popultion can be of any race. N/A means not available. **Source:** U.S. Census Bureau, American Community Survey (ACS) 2016 - 2020. *Population by Language Spoken at Home is available at the census tract summary level and up.


May 08, 2023 3/3

Manzanares Offload Station



American Indian Reservations

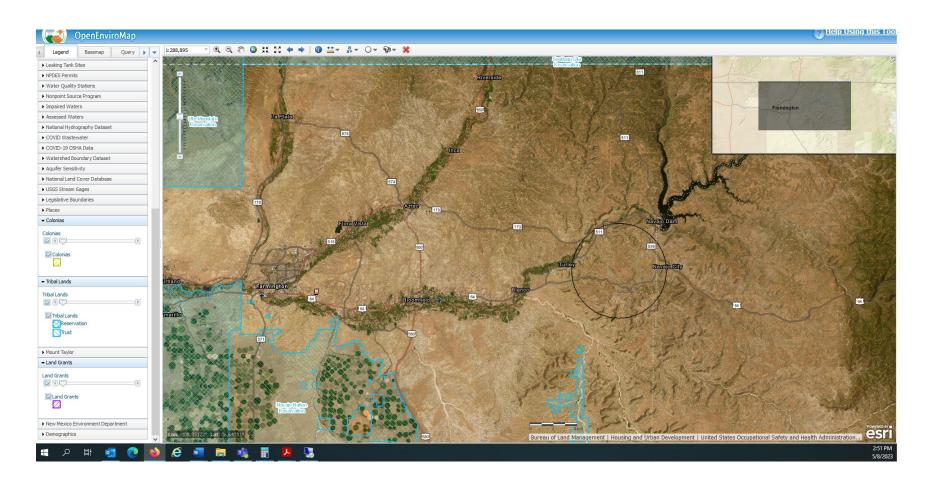
Manzanares Offload Station



Esri, HERE, Garmin, Earthstar Geographics

Manzanares Loadoff Station – P272R1 – 4-mile radius map

Latitude: 36.747778 Longitude: -107.675556



Manzanares Loadoff Station – P272R1 – 4-mile radius map

Latitude: 36.747778 Longitude: -107.675556

