

## LEGAL NOTICE

and

### Preliminary Determination for an Air Quality Permit for DCP Operating Company LP

DCP Operating Company LP, 10 Desta Drive

Suite 500 West, Midland, TX has submitted an air quality permit application to the Air Quality Bureau (AQB), New Mexico Environment Department (NMED) for an air quality permit to modify Lovington Booster Station. The application file has been assigned Permit No. 0423M8 and TEMPO Agency Interest ID No. 598. The exact location of the facility is be at latitude 32 degrees, 52 minutes, 18 seconds and longitude -103 degrees, 17 minutes, 46 seconds, Datum: WGS 84. To aid in locating this facility, the approximate location is 3.7 miles southeast of Lovington in Lea County, NM.

The proposed modification will consist of replacing the Waukesha L7042GSI engine with a Caterpillar G-3516TALE, revise emissions for the existing Caterpillar G-3516TALE, update flare emissions, and add malfunction emissions of up to 10 tpy for NO<sub>x</sub>, CO, VOC, SO<sub>x</sub>.

Total air pollutant emissions to the atmosphere are estimated to be approximately: Nitrogen Oxides (NO<sub>x</sub>) at 56.95 tons per year (tpy); Carbon Monoxide (CO) at 64.83 tpy; Volatile Organic Compounds (VOC) at 65.55 tpy; Sulfur Dioxide (SO<sub>2</sub>) at 10 tpy; Total Suspended Particulate Matter (TSP) at XX tpy, Particulate Matter 10 microns or less (PM<sub>10</sub>) at XX tpy, and Particulate Matter 2.5 microns or less (PM<sub>2.5</sub>) at XX tpy, and green house gas CO<sub>2</sub>e < 75,000 tpy These emission estimates could change slightly during the course of the Department's review of the application.

The NMED has conducted a preliminary review of the information submitted with the permit application. The preliminary review and applicant's analysis of ambient air quality impacts indicates that the facility's air emissions will meet the air quality standards for NO<sub>x</sub>, CO, SO<sub>x</sub>, HAPs, Formaldehyde. VOCs are a pre-cursor to ozone and the NMED does not require an individual ozone ambient impact analysis for each application. To determine compliance with national ambient air quality standards for ozone, NMED uses air monitors to monitor ozone concentrations. A full review will evaluate the estimated emission rates for the pollutants listed in this public notice and determine compliance with ambient air quality requirements and standards.

Based on the applicant's analysis, a preliminary determination is that this facility will comply with the requirements of Title 20, New Mexico Administrative Code (NMAC), Chapter 2, Parts 3, 7, 61, 72, 73, 75, 77 and 82; 40 CFR 50; 40 CFR 60 Subparts JJJJ; 40 CFR 63 Subparts ZZZZ; and the New Mexico Air Quality Control Act. Therefore, the preliminary intent of NMED is to issue the air quality permit on or before May 2, 2019.

To ensure compliance with state and federal air regulations, the permit is expected to include conditions that limit the emissions, hours of operation, production rate, and conditions that will require record keeping and reporting to the Department.

The permit application is available for review in electronic or hard copy at the Air Quality Bureau Office, 525 Camino de los Marquez Suite 1, Santa Fe, New Mexico. To arrange viewing of this application contact Greg Tickle, at 505-476-4333 or [greg.tickle@state.nm.us](mailto:greg.tickle@state.nm.us). The permit application is also available at the NMED Hobbs Office, located at: 2120 N. Alto, Hobbs, NM 88240 for public review.

All interested persons have thirty (30) days from the date this notice is published, to notify the Department in writing of their interest in the permit application. The written comments should refer to the

## Attachment A – Legal Notice

company name, facility name and Permit No. (or send a copy of this notice along with your comments). The written comments shall state the nature of the issues raised and how it relates to the requirements of applicable state and federal air quality regulations and the Clean Air Act. The written comments should be mailed to Todd Sherrill, New Mexico Environment Dept., Air Quality Bureau, Permit Section, 525 Camino de los Marquez Suite 1, Santa Fe, NM 87505-1816.

The Department will notify all persons, who have provided written comments as to when and where the Department's analysis may be reviewed. Although all written comments will be made part of the public record, any person who does not express interest in writing before the end of this first thirty (30) day period will not receive such notification.

If the Department receives written public comment before the end of the Department's thirty (30) day public notice, the Department's analysis will be made available for review for thirty (30) days at the NMED district or field office nearest to the source before the permit will be issued. Written comments on the analysis or permit application may be submitted to the Department during this second thirty (30) day period or at any time before the permit is issued or denied.

Questions or comments not intended to be part of the public record can be directed to Todd Sherrill at 505-476-4344. General information about air quality and the permitting process can be found at the Air Quality Bureau's web site. The regulation dealing with public participation in the permit review process is 20.2.72.206 NMAC. This regulation can be found in the "Permits" section of this web site. Este es un aviso de la oficina de Calidad del Aire del Departamento del Medio Ambiente de Nuevo México, acerca de las emisiones producidas por un establecimiento en esta área. Si usted desea información en español, por favor comuníquese con esa oficina al teléfono 505-476-5557.

### **Notice of Non-Discrimination**

NMED does not discriminate on the basis of race, color, national origin, disability, age or sex in the administration of its programs or activities, as required by applicable laws and regulations. NMED is responsible for coordination of compliance efforts and receipt of inquiries concerning non-discrimination requirements implemented by 40 C.F.R. Part 7, including Title VI of the Civil Rights Act of 1964, as amended; Section 504 of the Rehabilitation Act of 1973; the Age Discrimination Act of 1975, Title IX of the Education Amendments of 1972, and Section 13 of the Federal Water Pollution Control Act Amendments of 1972. If you have any questions about this notice or any of NMED's non-discrimination programs, policies or procedures, or if you believe that you have been discriminated against with respect to a NMED program or activity, you may contact: Kristine Yurdin, Non-Discrimination Coordinator, NMED, 1190 St. Francis Dr., Suite N4050, P.O. Box 5469, Santa Fe, NM 87502, (505) 827-2855, [nd.coordinator@state.nm.us](mailto:nd.coordinator@state.nm.us). You may also visit our website at <https://www.env.nm.gov/non-employee-discrimination-complaint-page/> to learn how and where to file a complaint of discrimination.

**Per 20.2.72.206.A(7), send all public notices to EPA Region 6 at [r6airpermits@epa.gov](mailto:r6airpermits@epa.gov) & Erica LeDoux at [LeDoux.Erica@epa.gov](mailto:LeDoux.Erica@epa.gov).** "Copies of all public notices shall be sent to US EPA Region VI, if requested by US EPA."

**Per 20.2.72.206.A(4), send notice to the following list of individuals and organizations who have requested to receive public notices:** "Provide the notice...by mail, which may include electronic mail, to all individuals and organizations identified on a list maintained by the department of those who have indicated in writing a desire to receive notices of all applications under this part..."

## Attachment B –Field Office Request

### District or Field Office Request

- The permit application available in Tempo and on the enclosed electronic disk and the attached Legal Notice are being sent to your office in accordance with 20.2.72.206 NMAC - Public Notice and Participation, which states: "the Department shall make available for public inspection the permit application, the Department's analysis, and the Department's preliminary determination. This material shall be available both at the Department's central office and the district or field office nearest to the proposed source." The Legal Notice contains the Department's preliminary determination.
- Please make these records available to public for a period one (1) year unless otherwise requested by the Air Quality Bureau.



**MICHELLE LUJAN GRISHAM**  
GOVERNOR

**HOWIE C. MORALES**  
LT. GOVERNOR

**New Mexico**  
**ENVIRONMENT DEPARTMENT**

525 Camino de los Marquez, Suite 1  
Santa Fe, NM 87505-1816  
Phone (505) 476-4300  
Fax (505) 476-4375  
[www.env.nm.gov](http://www.env.nm.gov)



**JAMES C. KENNEY**  
CABINET SECRETARY

**JENNIFER J. PRUETT**  
DEPUTY SECRETARY

**PUBLIC INVOLVEMENT PLAN (PIP)**  
**Air Quality Bureau Air Permit Application**

Version P5.09.19

Date: 1/18/2019

Applicant: DCP Operating Company

Facility Name: Lovington Booster Station

Air Quality Permit Application Number: 0423M8

Location: This Facility is approximately 3.7 miles southeast of Lovington, Lea County, New Mexico

Latitude: 32.871666

Longitude: -103.296111

**1. Overview of Air Quality Bureau's plan of action for addressing the community's needs and concerns for processing Air Quality Permit Applications:**

The New Mexico Environment Department (Department), Air Quality Bureau (AQB) developed this Public Involvement Plan (PIP) for the processing of air quality permit applications in accordance with the requirements at 20.2.72 NMAC for this facility. This air quality regulation does require public participation outreach throughout different stages of the permitting process. The AQB will meet the public participation requirements by following this PIP, which includes all applicable policy, regulatory and statutory public participation requirements.

In developing this PIP, community participation needs for this permitting action were assessed to ensure appropriate promotion of public outreach by identifying whether there is a combination of environmental and demographic factors (i.e., low income community, minority community, limited English proficiency individuals, Linguistically Isolated Households, etc.) that may impact public participation. This assessment identifies community outreach needs and provides for public access opportunities above and beyond statutorily mandated requirements, and underscores the provision of adequate public access to information about this permit application.

As much as possible, public participation and informational activities related to this permit application will be held within the regulatory timelines outlined below.

- a. AQB regulations at 20.2.72 NMAC require that the application must be ruled complete or incomplete no more than 30 days after receipt, and that a public notice for this application



must be published in a newspaper of general circulation where the facility is located. See section 4.c below for more information.

The public notice contains a paragraph in Spanish directing Spanish speaking interested parties to call the AQB at (505) 476-5557 to speak to Spanish speaking staff for additional information regarding this permitting action.

- b. The AQB will provide a copy of the public notice, the air quality permit application, and this PIP to the NMED field office at:

**Hobbs**  
2120 N. Alto  
Hobbs, NM 88240  
Phone (575) 397-6910  
Fax (575) 397-6916

- c. AQB regulations require that the public notice be sent to interested parties maintained on a mailing list. See Section 4.b below for more information.
- d. AQB regulations require that the public notice be sent to the “appropriate agency” as defined at 20.2.72 NMAC. See Section 4.e below for more information.
- e. Public notice shall be followed by a 30-day public comment period that starts on the day that the notice is published in the newspaper. See Section 4.g below for details.
- f. AQB regulations require that the permit must be issued, issued subject to conditions, or denied within ninety (90) days after the department deems the application administratively complete.

## **2. Contact list of AQB staff with phone numbers and email addresses:**

- a. **AQB contact for questions about this application or PIP (included in public notices and outreach materials):**

Todd Sherrill  
New Mexico Environment Department  
Air Quality Bureau  
525 Camino de los Marquez, Suite 1  
Santa Fe, New Mexico, 87505  
(505) 476-4344  
todd.sherrill2@state.nm.us

Electronic copies will be available at the following link, which will be included in public notices and outreach materials as appropriate: [https://www.env.nm.gov/air-quality/aqb-p\\_current\\_permitting\\_activites/](https://www.env.nm.gov/air-quality/aqb-p_current_permitting_activites/)

- b. **Non-English Language Speaker Assistance and Accommodations**

The AQB may hold public meetings, open houses, stakeholder meetings, and/or a formal hearing depending on the interest in the application. Language assistance services may be arranged for translation of documents for meetings, for translators during meetings and for

obtaining services for persons with disabilities. A phone-based interpretation service may be available for languages other than English.

### 3. Description of the community/stakeholder groups:

To provide for adequate public participation opportunities and meaningful involvement of persons regarding this permit application and to address potential or existing environmental justice areas, the affected communities must first be identified, informed about proposed environmental actions affecting the community, and invited to share their comments and concerns. The EJSCREEN tool developed by the U.S. Environmental Protection Agency (EPA) helps identify communities that are low income and minority populations that may benefit from a variety of approaches for notification and outreach communication.

Using the default 4 mile radius from the facility, the results of the EJScreen ACS Summary Report (attached) are listed in the table below.

Population and Income Data			
Total Population:	140	Per capita income of community:	\$21,065
Minority Population, %:	45%	US Per Capita Income*:	\$29,829
Total number of households:	45	Total Number (and Percent) of Linguistically Isolated Households:	0%

\*US Per Capita Income 2012-2016; <https://www.census.gov/quickfacts/fact/table/US/HSG030210>

Population by Race, %		Population by Ability to Speak English, %	
White	83%	Speak Only English	61%
Black	1%	Non-English at Home	39%
American Indian	1%	Speak English "very well"	31%
Asian	0%	Speak English "well"	5%
Pacific Islander	0%	Speak English "not well"	2%
Other Race	11%	Speak English "not at all"	0%
Two or More Races	5%	Speak English "less than very well"	7%

Linguistically Isolated Household Details, %		List other Languages (if applicable)	
Speak Spanish	N/A*		
Speak Other Indo-European Languages	N/A		
Speak Asian Pacific Island Languages	N/A		
Speak Other Languages	N/A		

\*N/A = Not Applicable because there are no linguistically isolated households

In addition, the following community or stakeholder groups have been identified: none.

History of public involvement in air permitting during the last 10 years: none

It is important for the AQB to incorporate the linguistic and communication needs of this community when conducting public outreach and participation activities. To help accomplish this, the AQB will provide information in English in public comment notices, public meeting notices (if applicable), and other announcements (radio broadcasts, brochures, signs, postcards, etc.) and strive to make public participation efforts as inclusive as possible within AQB budget and time limitations. The Hobbs NMED field office will serve as access areas for the AQB to leave hard copies of important documents and information about how to comment on this permit application.

#### **4. Detailed actions and outreach activities the AQB Permitting Section will take to reach the affected public:**

##### **a. Overview**

Based on the demographics report discussed in the PIP, the history of public involvement at the facility and the facility background, basic information about public involvement opportunities will be in English. This information will include how to request materials in Spanish or to speak with AQB staff through an interpreter. Further details about public participation for this activity are outlined below.

**The AQB maintains information regarding this air quality permit application at the following locations:**

- i. On the Air Quality Bureau website, see Section 2.a above.**
- ii. At the District Office listed in Section 1.b above.**
- iii. At the main office location:**  
New Mexico Environment Department  
Air Quality Bureau  
525 Camino de los Marquez, Suite 1  
Santa Fe, New Mexico, 87505

##### **b. Postal Mailing or E-Mailing of Notices to Persons on the Facility-Specific Mailing List**

AQB regulations require notification to persons who have expressed interest in applications. The AQB maintains a mailing list that includes individuals interested in permit applications from particular facilities or geographic areas. Notifications may be sent through physical mail and/or an email.

The list also includes addresses within fifty kilometers of the boundary of other states, Bernalillo county, or a Class I area.

##### **c. Notices in the State Newspaper and Local Newspapers**

The public notice for this permit application will be published in English in the Legal Section of the Hobbs News-Sun newspaper.

Website for this publication is listed below:

Hobbs News Sun:

English: <http://www.hobbsnews.com/>

**d. Mailing to the Governor or President of Indian Tribes, Pueblos or Nations**

AQB regulations and the evaluation of the facility location and associated demographics, require notification to Tribes, Pueblos or Nations about this permit application for facilities located within a specified distance.

There are no Tribes, Pueblos, or Nations within 10 of this facility.

**e. Affected Local, State, or Federal Government Agencies, and Active Land Grants**

AQB regulations require identifying and notifying local, state or federal government agencies about this permit application.

The following affected Local, State, or Federal Government Agencies will be notified by email:

US EPA Region VI, at [r6airpermits@epa.gov](mailto:r6airpermits@epa.gov)

State of Texas at [AIRPERM@tceq.texas.gov](mailto:AIRPERM@tceq.texas.gov)

**Public Meeting Notices, Public Comment Notices, and Other Notices**

AQB may hold public meetings, open houses, stakeholder meetings, and/or a formal hearing depending on the interest in the application. Based on historical information and the results of the initial screening, there is no public meeting planned at this time for this permit application. If it is determined that a public meeting will be required, notice will be provided to the community as follows:

- 1) Via a newspaper of general circulation in the area closest to the location of the facility.
- 2) Locations commonly frequented by the general public, such as a nearby post office, public library, or city hall.
- 3) All persons and organizations that have expressed interest and are on a list maintained by AQB.
- 4) Via a public service announcement to at least one radio or television station which serves the municipality or county in which the source is or is proposed to be located.
- 5) The notices will be translated for non-English speaking participants, if required.
- 6) The notices will include information for requesting accommodations for those with disabilities as listed in item 2b above.

AQB will locate an appropriate venue based on the availability to the community to access the meeting, and the specific needs of the affected community (e.g. size of community, community locations, impacts, etc.).

AQB may reschedule the meeting due to inclement weather. If rescheduled, AQB will provide as much advance notice as possible and reschedule for an appropriate time and date.

Meetings will be scheduled to make them as accessible and user-friendly as practical, considering work schedules, dinner hours and other community commitments. To the extent possible, the meeting will be held at a location that is local and convenient, and meet American with Disabilities Act (ADA) standards. In addition, whenever practical and




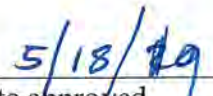
appropriate, translators for limited-English speaking communities, or assistance for hearing-impaired individuals may be available. Information in public notices for a public meeting will adhere to AQB regulations, statutes and policies.

**f. Public Comment Periods**

AQB regulations require that all interested persons have thirty (30) days from the date the public notice is published to express an interest in writing in the permit application. If AQB receives written public comment before the end of the thirty (30) day public comment period, the analysis of the application will be made available for review for thirty (30) days on the Air Quality Bureau Website and at the NMED Hobbs District office (address listed in Section 1.b above).

The PIP has been reviewed and approved by the AQB Bureau Chief.

  
for Liz Bisbey-Kuehn  
Bureau Chief  
Air Quality Bureau

  
Date approved

Attachments: EJSCREEN Printout

Location: User-specified point center at 32.871666, -103.296111  
 Ring (buffer): 4-mile radius  
 Description: Lovington Booster Station

Summary of ACS Estimates		2012 - 2016
Population		140
Population Density (per sq. mile)		3
Minority Population		63
% Minority		45%
Households		45
Housing Units		49
Housing Units Built Before 1950		5
Per Capita Income		21,065
Land Area (sq. miles) (Source: SF1)		48.76
% Land Area		100%
Water Area (sq. miles) (Source: SF1)		0.07
% Water Area		0%

	2012 - 2016 ACS Estimates	Percent	MOE (±)
<b>Population by Race</b>			
Total	140	100%	402
Population Reporting One Race	133	95%	694
White	116	83%	382
Black	1	1%	67
American Indian	1	1%	47
Asian	0	0%	11
Pacific Islander	0	0%	16
Some Other Race	15	11%	171
Population Reporting Two or More Races	7	5%	63
Total Hispanic Population	60	43%	351
Total Non-Hispanic Population	80		
White Alone	77	55%	231
Black Alone	1	1%	67
American Indian Alone	1	1%	47
Non-Hispanic Asian Alone	0	0%	11
Pacific Islander Alone	0	0%	11
Other Race Alone	0	0%	11
Two or More Races Alone	1	1%	24
<b>Population by Sex</b>			
Male	76	54%	266
Female	64	46%	196
<b>Population by Age</b>			
Age 0-4	3	2%	76
Age 0-17	45	32%	152
Age 18+	95	68%	221
Age 65+	11	8%	64

**Data Note:** Detail may not sum to totals due to rounding. Hispanic population can be of any race.  
 N/A means not available. Source: U.S. Census Bureau, American Community Survey (ACS) 2012 - 2016.



Location: User-specified point center at 32.871666, -103.296111

Ring (buffer): 4-mile radius

Description: Lovington Booster Station

	2012 - 2016 ACS Estimates	Percent	MOE (±)
<b>Population 25+ by Educational Attainment</b>			
Total	90	100%	240
Less than 9th Grade	4	4%	67
9th - 12th Grade, No Diploma	15	17%	86
High School Graduate	29	32%	127
Some College, No Degree	23	25%	100
Associate Degree	3	3%	46
Bachelor's Degree or more	19	21%	84
<b>Population Age 5+ Years by Ability to Speak English</b>			
Total	137	100%	377
Speak only English	84	61%	197
Non-English at Home <sup>1+2+3+4</sup>	53	39%	280
<sup>1</sup> Speak English "very well"	43	31%	196
<sup>2</sup> Speak English "well"	7	5%	120
<sup>3</sup> Speak English "not well"	3	2%	81
<sup>4</sup> Speak English "not at all"	0	0%	20
<sup>3+4</sup> Speak English "less than well"	3	2%	81
<sup>2+3+4</sup> Speak English "less than very well"	10	7%	144
<b>Linguistically Isolated Households*</b>			
Total	0	100%	34
Speak Spanish	0	100%	32
Speak Other Indo-European Languages	0	0%	11
Speak Asian-Pacific Island Languages	0	0%	11
Speak Other Languages	0	0%	11
<b>Households by Household Income</b>			
Household Income Base	45	100%	105
< \$15,000	4	9%	26
\$15,000 - \$25,000	4	8%	33
\$25,000 - \$50,000	10	21%	84
\$50,000 - \$75,000	5	12%	43
\$75,000 +	22	50%	84
<b>Occupied Housing Units by Tenure</b>			
Total	45	100%	105
Owner Occupied	32	70%	85
Renter Occupied	14	30%	78
<b>Employed Population Age 16+ Years</b>			
Total	106	100%	286
In Labor Force	67	63%	194
Civilian Unemployed in Labor Force	0	0%	29
Not In Labor Force	39	37%	184

**Data Note:** Detail may not sum to totals due to rounding. Hispanic population can be of any race.

N/A means not available. Source: U.S. Census Bureau, American Community Survey (ACS)

\*Households in which no one 14 and over speaks English "very well" or speaks English only.

## EJSCREEN ACS Summary Report



Location: User-specified point center at 32.871666, -103.296111

Ring (buffer): 4-mile radius

Description: Lovington Booster Station

	2012 - 2016 ACS Estimates	Percent	MOE (±)
<b>Population by Language Spoken at Home*</b>			
Total (persons age 5 and above)	N/A	N/A	N/A
English	N/A	N/A	N/A
Spanish	N/A	N/A	N/A
French	N/A	N/A	N/A
French Creole	N/A	N/A	N/A
Italian	N/A	N/A	N/A
Portuguese	N/A	N/A	N/A
German	N/A	N/A	N/A
Yiddish	N/A	N/A	N/A
Other West Germanic	N/A	N/A	N/A
Scandinavian	N/A	N/A	N/A
Greek	N/A	N/A	N/A
Russian	N/A	N/A	N/A
Polish	N/A	N/A	N/A
Serbo-Croatian	N/A	N/A	N/A
Other Slavic	N/A	N/A	N/A
Armenian	N/A	N/A	N/A
Persian	N/A	N/A	N/A
Gujarathi	N/A	N/A	N/A
Hindi	N/A	N/A	N/A
Urdu	N/A	N/A	N/A
Other Indic	N/A	N/A	N/A
Other Indo-European	N/A	N/A	N/A
Chinese	N/A	N/A	N/A
Japanese	N/A	N/A	N/A
Korean	N/A	N/A	N/A
Mon-Khmer, Cambodian	N/A	N/A	N/A
Hmong	N/A	N/A	N/A
Thai	N/A	N/A	N/A
Laotian	N/A	N/A	N/A
Vietnamese	N/A	N/A	N/A
Other Asian	N/A	N/A	N/A
Tagalog	N/A	N/A	N/A
Other Pacific Island	N/A	N/A	N/A
Navajo	N/A	N/A	N/A
Other Native American	N/A	N/A	N/A
Hungarian	N/A	N/A	N/A
Arabic	N/A	N/A	N/A
Hebrew	N/A	N/A	N/A
African	N/A	N/A	N/A
Other and non-specified	N/A	N/A	N/A
Total Non-English	N/A	N/A	N/A

**Data Note:** Detail may not sum to totals due to rounding. Hispanic population can be of any race.

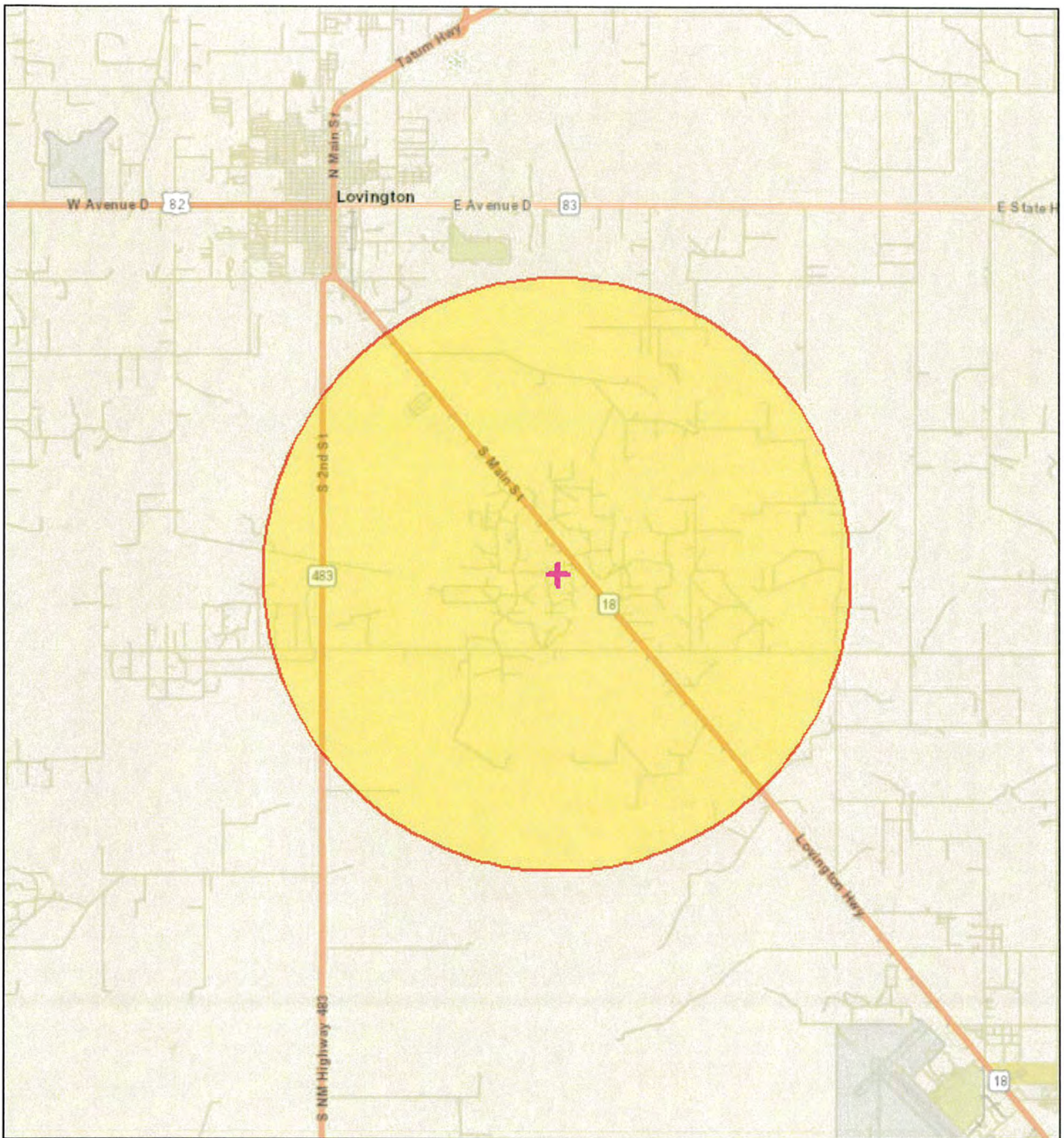
N/A means not available. Source: U.S. Census Bureau, American Community Survey (ACS) 2012 - 2016.

\*Population by Language Spoken at Home is available at the census tract summary level and up.





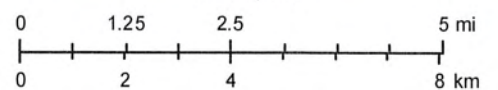
# Lovington Booster Station



January 24, 2019

-  Buffer Area
-  Digitized Point

1:144,448



Sources: Esri, HERE, Garmin, USGS, Intermap, INCREMENT P, NRCan, Esri Japan, METI, Esri China (Hong Kong), Esri Korea, Esri (Thailand), NGCC, © OpenStreetMap contributors, and the GIS User Community

